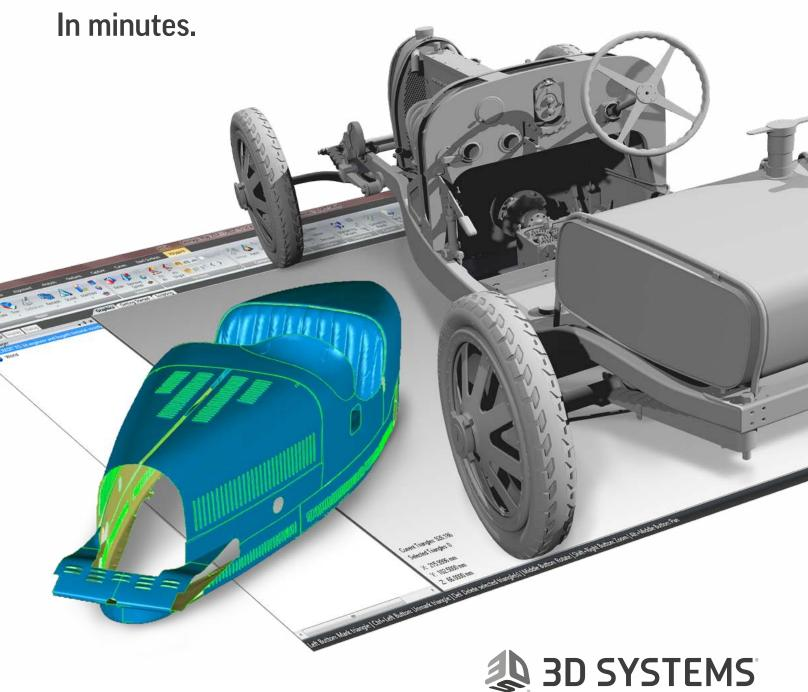
# W Geomagic Wrap®

Scan It, Mesh It, Surface It.



**Geomagic Wrap**® delivers the industry's most powerful toolbox to transform 3D scan data and imported files into 3D models for immediate use downstream. From engineering to entertainment, art to archaeology and manufacturing to museums, people from every walk of life are effortlessly reverse engineering perfect 3D models from scan data and 3D files using Geomagic Wrap.

#### Revolutionize Your 3D Workflows

Geomagic Wrap delivers the most easy-to-use, affordable, fast, accurate path from point clouds to 3D polygonal and surface models that can be used instantly in downstream engineering, manufacturing, engineering, art, industrial design and more. As part of your 3D digital thread, Geomagic Wrap provides the digital bridge to allow you to create perfect data to use directly in 3D printing, milling, archiving and multiple other 3D uses.


With Geomagic's advanced Exact Surfacing tools included Geomagic Wrap delivers power yet ease-of-use in cutting-edge modeling functions for that flawless 3D model. Scripting and macros available also automate functions for repetitive tasks during the reverse engineering process.

#### Accurately and Effortlessly Build Usable 3D Data

Geomagic Wrap enables users to transform point cloud data, probe data and intermingle imported 3D formats (STL, OBJ, etc.) into 3D polygon meshes and surface models for immediate use. Unique automated tools for rapid point cloud cleanup and surfacing allow you to perform complex tasks quickly and with confidence. Color data from 3D scans can be edited and managed, edited and saved as texture maps for your color 3D prints.

#### Lifelike renderings in Minutes

With each seat of Wrap you get a seat of KeyShot for 3D Systems, the easiest and most effective 3D rendering software on the market. With KeyShot and Geomagic, you can make designs and renderings that delight clients and amaze colleagues.



## **Key Features**

Geomagic Wrap's comprehensive toolbox of point cloud and polygon editing features, plus powerful surfacing tools, help you create high-quality 3D models faster.

Support for the industry's widest range of non-contact 3D scanning and probe devices

Point cloud editing and fast creation of accurate polygonal models based on the 3D scan data

Powerful Remesh tool for fast, accurate create clean polygon models from dirty scan data

Polygon editing tools for hole filling, smoothing, patching and water tight model creation

Immediately use the data from Geomagic Wrap for 3D printing, rapid prototyping, and manufacturing.

Render your data immediately in KeyShot to make stunning, photorealistic visualizations of your designs Curve and hard feature extraction from polygon bodies for Design from Scan data applications

Powerful scripting tools enable the extension of Wrap far beyond its off-the-shelf capabilities and the full automation of the

Precise surfacing of the model into NURBS using the easy and comprehensive Exact Surfacing interface

Extensive Exact Surfacing tools give more control over your surface quality and layout, and allows for total control over NURBS patch layout, surface quality, and continuity.

File export formats include: WRP, IGES, X\_T, SAT, PRC, STEP, VDA, NEU, 3DS, DXF, OOGL, IV, PLY, STL, WRL, OBJ

### **Primary Industries**

- Aerospace
- · Heavy equipment
- Medical
- Automotive & Durable Goods
- Electronics
- Tool & Die/Foundry
- Consumer Products
- Archeology
- · Art & Entertainment
- · Research & Education

### Workflows

#### Scan

Capture realworld data using scanners and probes



#### Process

Make exact 3D models directly from the captured data



#### 3D Print

Output to 3D print, CNC and other downstream processes

Images Courtesy : USF AIST



#### Scan

Capture realworld data using scanners and probes




#### Mesh

Make exact 3D models directly from the captured data



#### **Surface**

Transfer
3D surface model
to other CAD
software



#### Scan

Capture realworld data using scanners and probes



#### Mesh

Make exact 3D models directly from the captured data



#### Render

Use downstream for special effects, movies and more

Images Courtesy: Craig Crane



### Geomagic Wrap supports all 3D digitizers, cameras, and scanners in XYZ/ASCII format, and it handles ordered and unordered surface and volume data.

- 3PI ShapeGrabber
- 3DS 3D Studio
- AC Steinbichler
- ASC generic ASCII
- BIN, SWL Perceptron
- BRE Breuckmann
- BTX Surphaser
- CDK, CDM, RGV, RVM, VVD Konica Minolta
- COP Pulsetech
- CWK Kreon
- DBT Digibotics
- FLS Faro LS
- · G3D, SURF GOM
- GPD Geomagic

- GTI Genex
- HYM Hymarc
- ICV Solutionix
- IV OpenInventor
- IQMOD, iQWSP, iQSCAN IQvolution
- MET, MTN Metron
- MPC, TOC MantisVision
- NAS Nastran
- NET InSpeck
- OPD Optimet
- OPT Open Technologies
- PCN LDI
- PCT Vialux
- PIX Roland

- PTX Leica
- SAB2 Nikon
- SCN, MGP Laser Design
- SCN Next Engine
- SNX Solutionix
- SWL ScanWorks Light
- VDA VDA
- VVD Vivid
- XYZ Opton
- XYZN Cognitens
- ZFS Zoller & Frohlich

#### Import/Export:

- 3DS
- OBJ
- DXF
- PLY
   STL

- LWO
- VRML
- WRP
- VTX, ASC
- IGES

- STEP
- Parasolid
- Pro/ENGINEER
- SAT



3D Systems provides comprehensive 3D products and services, including 3D printers, print materials, on-demand parts services and digital design tools. Its ecosystem supports advanced applications from the product design shop to the factory floor to the operating room. As the originator of 3D printing and a shaper of future 3D solutions, 3D Systems has spent its 30 year history enabling professionals and companies to optimize their designs, transform their workflows, bring innovative products to market and drive new business models. Specifications subject to change without notice. 3D Systems, Geomagic and the 3D Systems Logo are trademarks of 3D Systems, Inc. All other trademarks are the property of their respective owners.